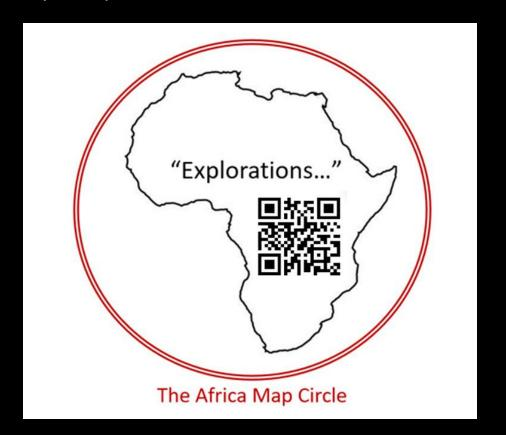
Online Research & Teaching with Africa Maps:

Tips, Techniques, Examples & Resources

T. C. Weiskel

Dipl. Soc. Anthrop (Oxon), DPhil (Oxon), MLS, FRGS

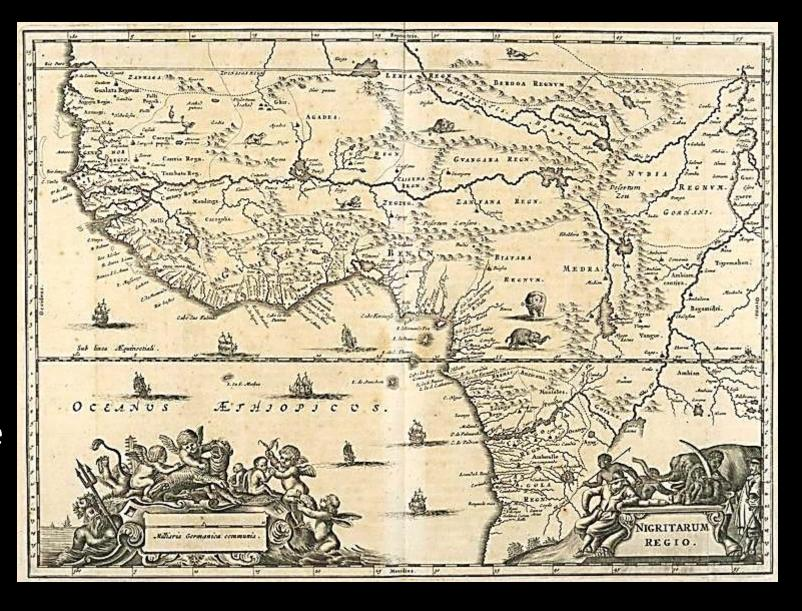





Accessing
Historical Maps
of Africa
for Research
and Teaching

Tips & Techniques for Online
Use & Citation

The Africa Map Circle







The Africa Map Circle

Why Africa Maps Matter

 The African continent was arguably the first one in the world to be mapped in its full outline.

 Africa maps were largely created by non-Africans.

 ...therefore, Africa maps can only be understood as multi-cultural documents.

The Africa Map Circle

These maps therefore require international and multi-cultural teams of students and scholars to be analyzed adequately.


Digital technology now makes it possible to share and analyze these maps around the globe.

The result is that the collaborative study of Africa maps can now provide a new paradigm for international and multicultural teaching & learning.

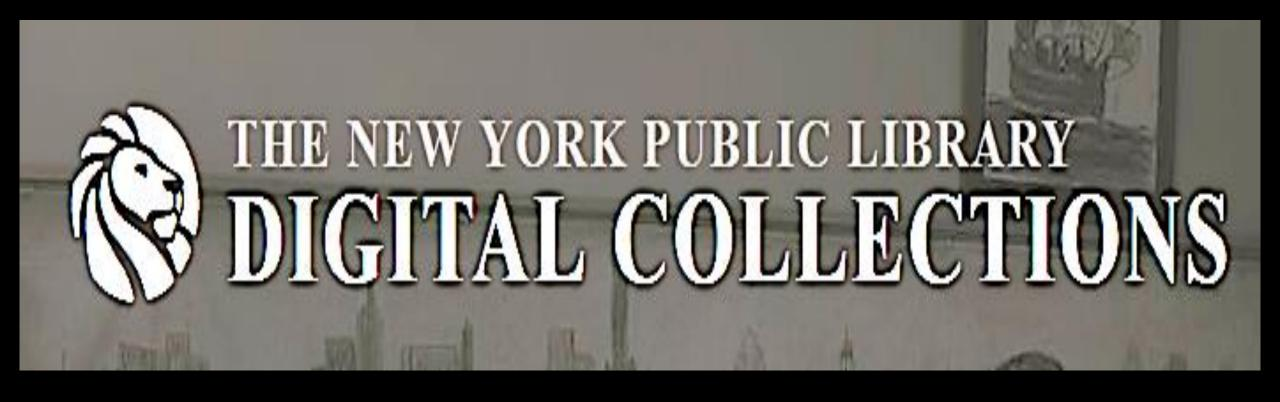


The Africa Map Circle

So let's take a look briefly at six different online historical map resources on Africa...starting with the



https://www.loc.gov/maps/?q=Africa



https://digitalcollections.nypl.org/search/index?utf 8=%E2%9C%93&keywords=Africa+maps#



https://exhibits.stanford.edu/maps-of-africa

ILLINOIS LIBRARY

Digital Collections



Home / Rare Book & Manuscript Library / Maps of Africa to 1900

Maps of Africa to 1900

https://digital.library.illinois.edu/collections/8132f520-e3fb-012f-c5b6-0019b9e633c5-f

LIBRARIES | DIGITAL COLLECTIONS

Explore Collections

Browse Items

COLLECTIONS > 16TH-EARLY 20TH CENTURY MAPS OF AFRICA

16th-Early 20th Century Maps of Africa

https://dc.library.northwestern.edu/collections/1c 2e2200-c12d-4c7f-8b87-a935c349898a and finally, one of the most powerful and immediately useful online libraries in the in the world....



http://www.afriterra.org/

So let's take a look briefly at six different online historical map resources on Africa...

Logo	Online Collection	Online Access
LIBRARY	The Library of Congress – Digital Maps of Africa	https://www.loc.gov/maps/?q=Africa
THE NEW YORK PUBLIC LIBRARY DIGITAL COLLECTIONS	NYPL- Digital Collections, Africa Maps	https://digitalcollections.nypl.org/search/index?utf8=%E2%9C%93&keywords=Africa+maps#
Stanford	Stanford University - Maps of Africa Online	https://exhibits.stanford.edu/maps- of-africa

So let's take a look briefly at six different online historical map resources on Africa...



 The COVID-19 lockdown has radically altered research, teaching, and learning in African studies at all levels -- from K-12 classrooms through advanced post-doctoral archival research.

- The COVID-19 lockdown has radically altered research, teaching, and learning in African studies at all levels -- from K-12 classrooms through advanced post-doctoral archival research.
- For the foreseeable future it will no longer be possible to watch a movie together in classroom, nor can groups take field-trips to museums to view important Africa collections, nor will it be possible to assemble in auditoriums to hear from a visiting guest speaker reporting on current circumstances in Africa.

• Further, while African studies has had to go "virtual" almost overnight, there are, so far, very few online "textbooks" that are accessible to assist teachers to design "virtual" classroom materials and teach under COVID-19 circumstances.

• Further, while African studies has had to go "virtual" almost overnight, there are, so far, very few online "textbooks" that are accessible to assist teachers to design "virtual" classroom materials and teach under COVID-19 circumstances.

• Fortunately, online African map libraries can help in this circumstance..... Both faculty AND students can begin now to use these online libraries to build new online curricula for learning & teaching about Africa....



Home / African Studies Association 2020 Annual Meeting Session Gallery
Online Research & Teaching with Africa Maps: Tips, Techniques, Examples & Resources

Session Title: (XXI-AN-21)Online Research & Teaching with Africa Maps: Tips,

Techniques, Examples & Resources

Session Type: AfricaNow!

Session Chair: Tim Weiskel, Africa Map Circle, Coordinator

Presenters:

Gerald Rizzo, President, Afriterra, The Catrographic Free Library

William Worger, University of California, Los Angeles

Henry Lovejoy, University of Colorado Boulder

Paul Lovejoy, Department of History, York University

Techniques, Examples & Resources

Session Type: AfricaNow!

Session Chair: Tim Weiskel, Africa Map Circle, Coordinator

Presenters:

Gerald Rizzo, President, Afriterra, The Catrographic Free Library

William Worger, University of California, Los Angeles

Henry Lovejoy, University of Colorado Boulder

Paul Lovejoy, Department of History, York University

Techniques, Examples & Resources

Session Type: AfricaNow!

Session Chair: Tim Weiskel, Africa Map Circle, Coordinator

Presenters:

Gerald Rizzo, President, Afriterra, The Catrographic Free Library

William Worger, University of California, Los Angeles

Henry Lovejoy, University of Colorado Boulder

Paul Lovejoy, Department of History, York University

Techniques, Examples & Resources

Session Type: AfricaNow!

Session Chair: Tim Weiskel, Africa Map Circle, Coordinator

Presenters:

Gerald Rizzo, President, Afriterra, The Catrographic Free Library

William Worger, University of California, Los Angeles

Henry Lovejoy, University of Colorado Boulder

Paul Lovejoy, Department of History, York University

Techniques, Examples & Resources

Session Type: AfricaNow!

Session Chair: Tim Weiskel, Africa Map Circle, Coordinator

Presenters:

Gerald Rizzo, President, Afriterra, The Catrographic Free Library

William Worger, University of California, Los Angeles

Henry Lovejoy, University of Colorado Boulder

Paul Lovejoy, Department of History, York University

Techniques, Examples & Resources

Session Type: AfricaNow!

Session Chair: Tim Weiskel, Africa Map Circle, Coordinator

Presenters:

Gerald Rizzo, President, Afriterra, The Catrographic Free Library

William Worger, University of California, Los Angeles

Henry Lovejoy, University of Colorado Boulder

Paul Lovejoy, Department of History, York University

Techniques, Examples & Resources

Session Type: AfricaNow!

Session Chair: Tim Weiskel, Africa Map Circle, Coordinator

Presenters:

Gerald Rizzo, President, Afriterra, The Catrographic Free Library

William Worger, University of California, Los Angeles

Henry Lovejoy, University of Colorado Boulder

Paul Lovejoy, Department of History, York University

For further discussion of these issues, please attend the online panel discussion during the African Studies Association 2020 online Annual Meetings.



Home / African Studies Association 2020 Annual Meeting Session Gallery
Online Research & Teaching with Africa Maps: Tips, Techniques, Examples & Resources

Session Title: (XXI-AN-21)Online Research & Teaching with Africa Maps: Tips,

Techniques, Examples & Resources

Session Type: AfricaNow!

Session Chair: Tim Weiskel, Africa Map Circle, Coordinator

Presenters:

Gerald Rizzo, President, Afriterra, The Catrographic Free Library

William Worger, University of California, Los Angeles

Henry Lovejoy, University of Colorado Boulder

Paul Lovejoy, Department of History, York University

AndrewApter, Department of History, UCLA



https://bit.ly/3kY48Pq

Online Research & Teaching with Africa Maps:

Tips, Techniques, Examples & Resources

T. C. Weiskel

Dipl. Soc. Anthrop (Oxon), DPhil (Oxon), MLS, FRGS



